



RUREST STATE

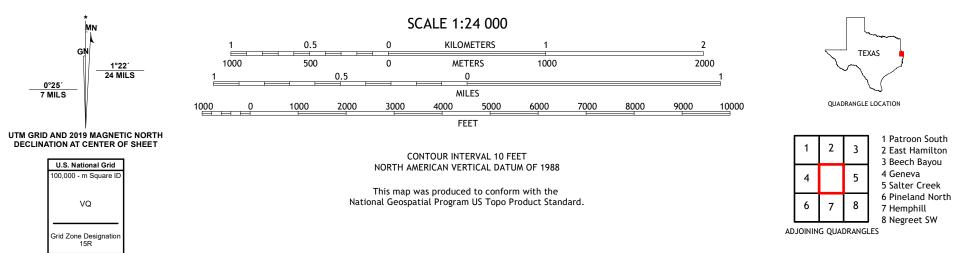
MILAM QUADRANGLE TEXAS - LOUISIANA 7.5-MINUTE SERIES



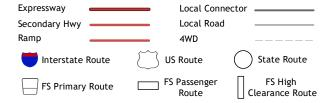


Produced by the United States Geological Survey North American Datum of 1983 (NAD83) World Geodetic System of 1984 (WGS84). Projection and 1 000-meter grid:Universal Transverse Mercator, Zone 15R This map is not a legal document. Boundaries may be generalized for this map scale. Private lands within government reservations may not be shown. Obtain permission before entering private lands.

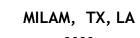
Imagery......NAIP, October 2016 - September 2019 Roads.......NAIP, October 2016 - September 2019 Roads within US Forest Service Lands.......FSTopo Data with limited Forest Service updates, 2012 Names......GNIS, 2000 - 2021 Hydrography......Sational Hydrography Dataset, 2003 - 2017 Contours......Multiple sources; see metadata file 2017 - 2021 Public Land Survey System......BLM, 2019 Wetlands......BLM, 2019



ROAD CLASSIFICATION



Check with local Forest Service unit for current travel conditions and restrictions.



2022