


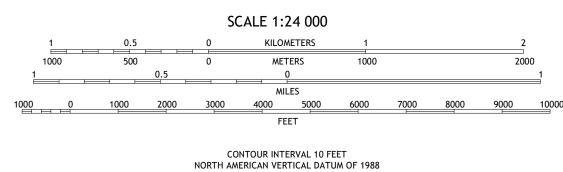


..FWS National Wetlands Inventory Not Available


Produced by the United States Geological Survey



Grid Zone Designation



This map was produced to conform with the National Geospatial Program US Topo Product Standard.



ADJOINING QUADRANGLES

ROAD CLASSIFICATION

US Route

4WD

Secondary Hwy -

Interstate Route

Ramp