

-99.7500° 31.2500°


428^{000m}E

18

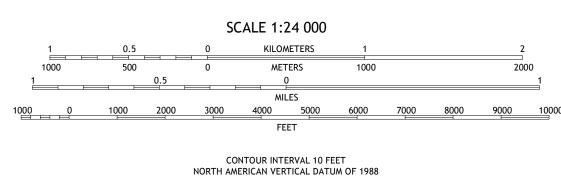
17

-99.8750°

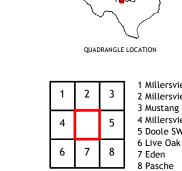
31.2500°



Grid Zone Designation



This map was produced to conform with the National Geospatial Program US Topo Product Standard, 2011. A metadata file associated with this product is draft version 0.6.18



25

24

ROAD CLASSIFICATION

US Route

Local Road

4WD

27

Secondary Hwy

Interstate Route

Ramp