




..FWS National Wetlands Inventory Not Available

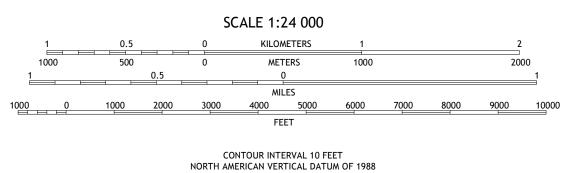
Produced by the United States Geological Survey

Boundaries...

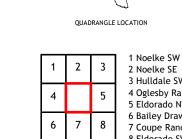
Wetlands...



Grid Zone Designation



This map was produced to conform with the National Geospatial Program US Topo Product Standard, 2011. A metadata file associated with this product is draft version 0.6.18



ADJOINING QUADRANGLES

ROAD CLASSIFICATION

US Route

Secondary Hwy

Interstate Route

Ramp

Local Road

State Route

4WD