


74

73

72

-98.2500°

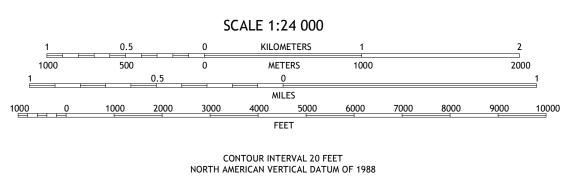
30.6250°



NU

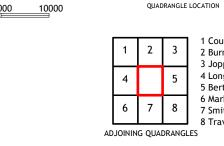
Grid Zone Designation 14R

75



This map was produced to conform with the National Geospatial Program US Topo Product Standard, 2011. A metadata file associated with this product is draft version 0.6.18

77

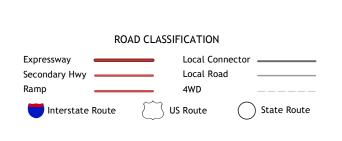


1 Council Creek 2 Burnet

3 Joppa 4 Longhorn Cavern 5 Bertram

6 Marble Falls 7 Smithwick 8 Travis Peak

80



82

<sup>5</sup>83<sup>000m</sup>E

-98.1250° 30.6250°

