
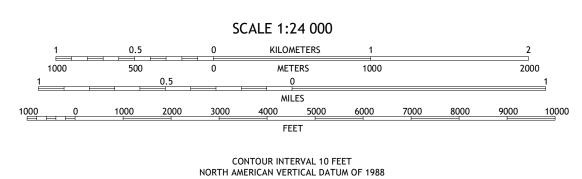
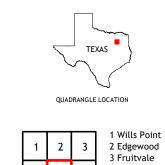


-96.0000°





This map was produced to conform with the National Geospatial Program US Topo Product Standard.



ADJOINING QUADRANGLES

4 Cedarvale 5 Canton

6 Prairieville 7 Phalba

8 Martins Mill

