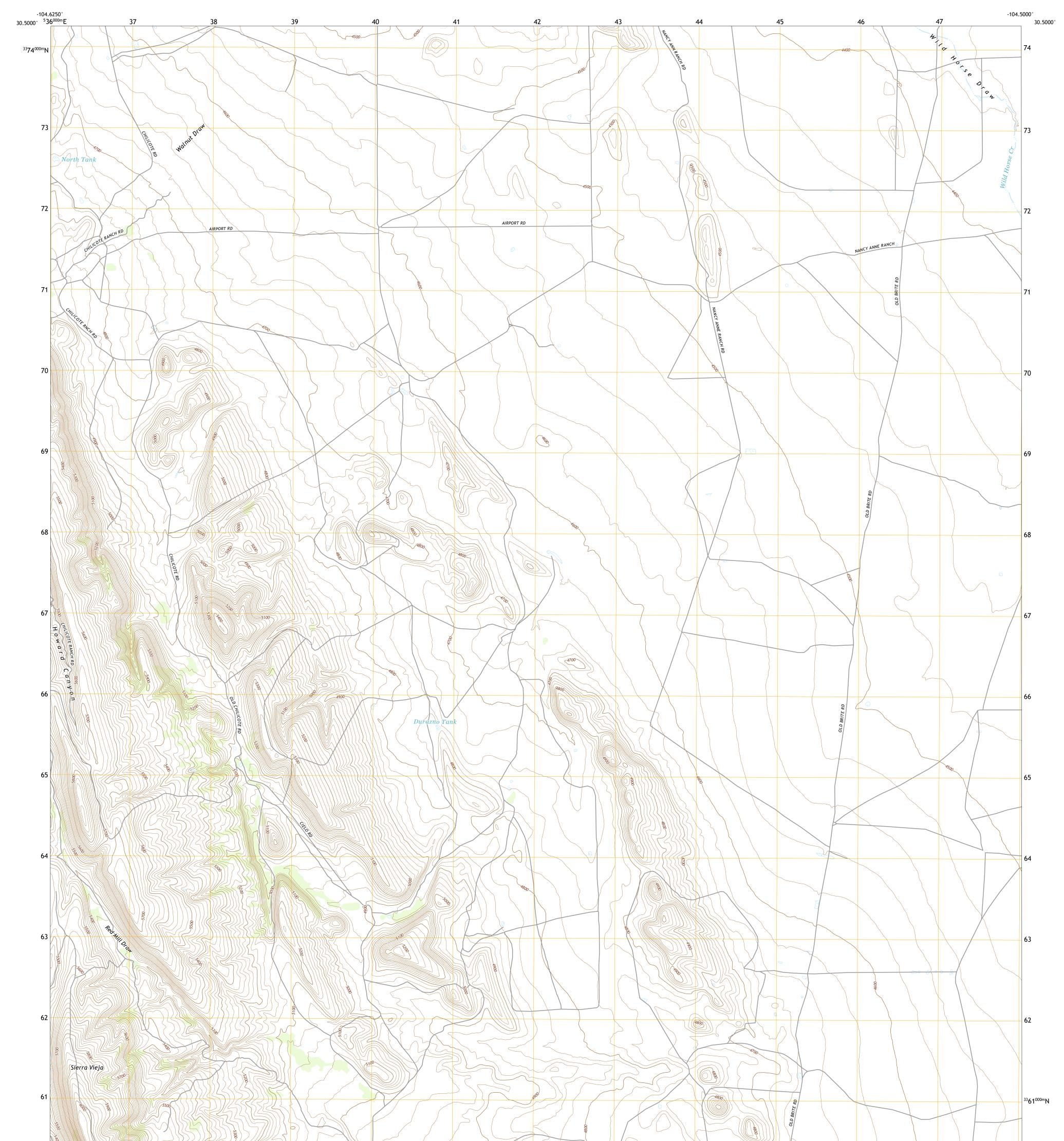
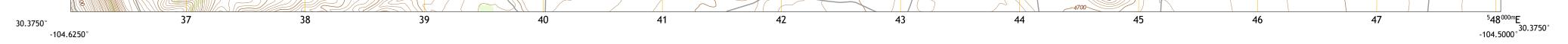


U.S. DEPARTMENT OF THE INTERIOR U.S. GEOLOGICAL SURVEY



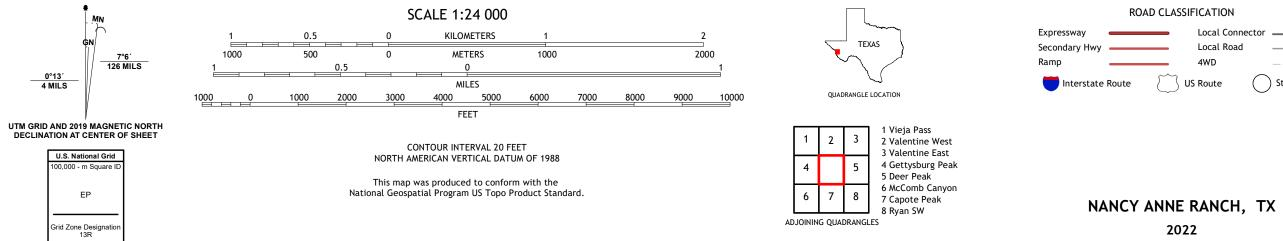






Produced by the United States Geological Survey North American Datum of 1983 (NAD83) World Geodetic System of 1984 (WGS84). Projection and 1 000-meter grid:Universal Transverse Mercator, Zone 13R This map is not a legal document. Boundaries may be generalized for this map scale. Private lands within government reservations may not be shown. Obtain permission before entering private lands.

......NAIP, September 2016 - November 2016 U.S. Census Bureau, 2015GNIS, 1979 - 2017 nal Hydrography Dataset, 2003 - 2018 ..National Elevation Dataset, 2020 see metadata file 2019 - 2021 Imagery.... Roads..... Names.....National Hydrography Dataset, 2003 -.....National Elevation Dataset,Multiple sources; see metadata file 2019 -Hydrography..... Contours.. Boundaries... ..FWS National Wetlands Inventory Not Available Wetlands...





2022

