

Produced by the United States Geological Survey

North American Datum of 1983 (NAD83) World Geodetic System of 1984 (WGS84). Projection and 1 000-meter grid:Universal Transverse Mercator, Zone 13R

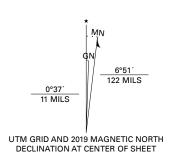
entering private lands.

Hydrography......

Imagery... Roads..... Names....

Boundaries...

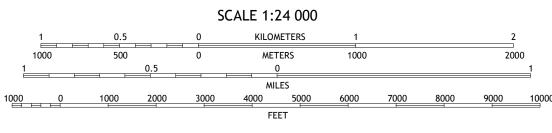
Wetlands...



FR

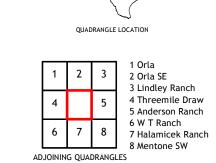
FQ

Grid Zone Designation 13R



CONTOUR INTERVAL 10 FEET NORTH AMERICAN VERTICAL DATUM OF 1988

This map was produced to conform with the National Geospatial Program US Topo Product Standard, 2011. A metadata file associated with this product is draft version 0.6.18



Secondary Hwy

Ramp

ROAD CLASSIFICATION

US Route

Local Road

State Route

4WD