


..FWS National Wetlands Inventory 1981 - 1983

29

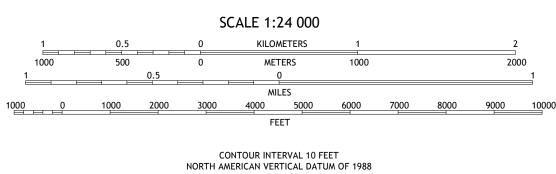
30.7500°

-93.7500°



VQ

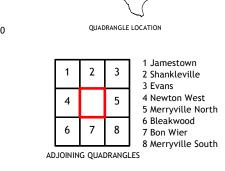
Grid Zone Designatio 15R



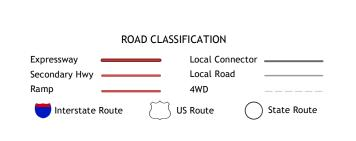
This map was produced to conform with the National Geospatial Program US Topo Product Standard, 2011. A metadata file associated with this product is draft version 0.6.18

34

33



37



39

440<sup>000m</sup>E

-93.6250°