
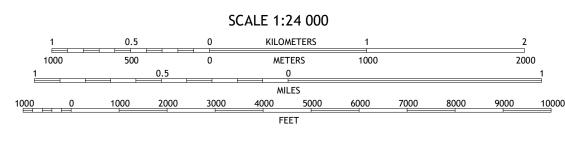


..FWS National Wetlands Inventory Not Available



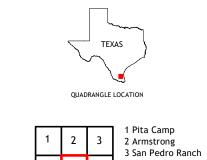
PQ

Grid Zone Designation



CONTOUR INTERVAL 5 FEET
NORTH AMERICAN VERTICAL DATUM OF 1988

This map was produced to conform with the National Geospatial Program US Topo Product Standard.



ADJOINING QUADRANGLES

4 Julian 5 Saltillo Well

6 Andrea Ranch 7 Rudolph

8 Rosita Lake

