




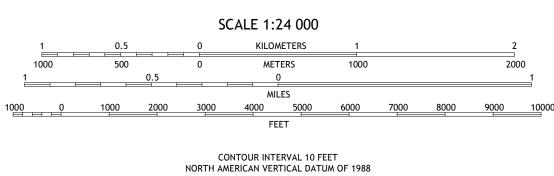
..FWS National Wetlands Inventory 1981 - 1982

Produced by the United States Geological Survey

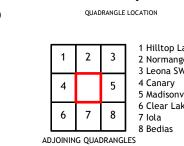


QV

Grid Zone Designation



This map was produced to conform with the National Geospatial Program US Topo Product Standard, 2011. A metadata file associated with this product is draft version 0.6.18



ROAD CLASSIFICATION

US Route

Secondary Hwy -

Interstate Route

Ramp

Local Road

State Route

4WD