


31.8750°

-102.8750°



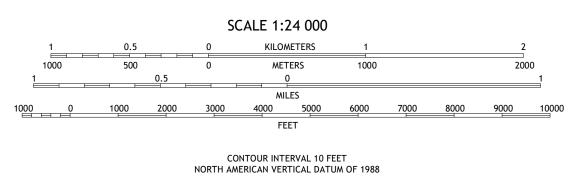
GR

Grid Zone Designation

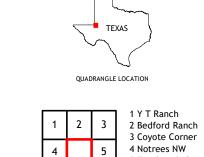
13S

13R

32°N



This map was produced to conform with the National Geospatial Program US Topo Product Standard.



ADJOINING QUADRANGLES

5 Turnbaugh Corner

6 Wheeler Ranch 7 Amburgey Ranch 8 Red Lakes



⁷12^{000m}E

-102.7500° 31.8750°