


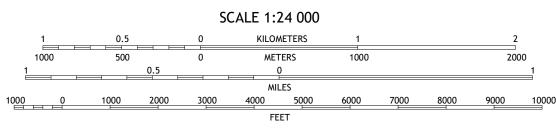
33.5000°

-94.7500°



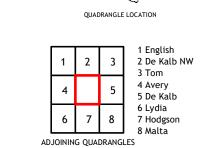
UT

Grid Zone Designation



CONTOUR INTERVAL 10 FEET NORTH AMERICAN VERTICAL DATUM OF 1988

This map was produced to conform with the National Geospatial Program US Topo Product Standard.



<sup>3</sup>49<sup>000m</sup>E 33.5000° -94.6250°