


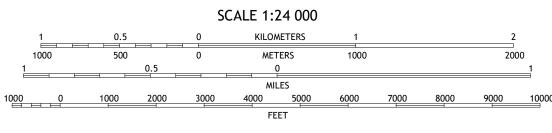
27.8750°

-97.6250°



Grid Zone Designation

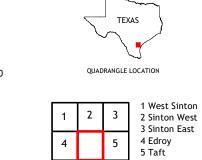
39



CONTOUR INTERVAL 5 FEET
NORTH AMERICAN VERTICAL DATUM OF 1988

This map was produced to conform with the National Geospatial Program US Topo Product Standard.

41



ADJOINING QUADRANGLES

6 Robstown 7 Annaville

8 Corpus Christi



45

⁶47^{000m}E

-97.5000° 27.8750°