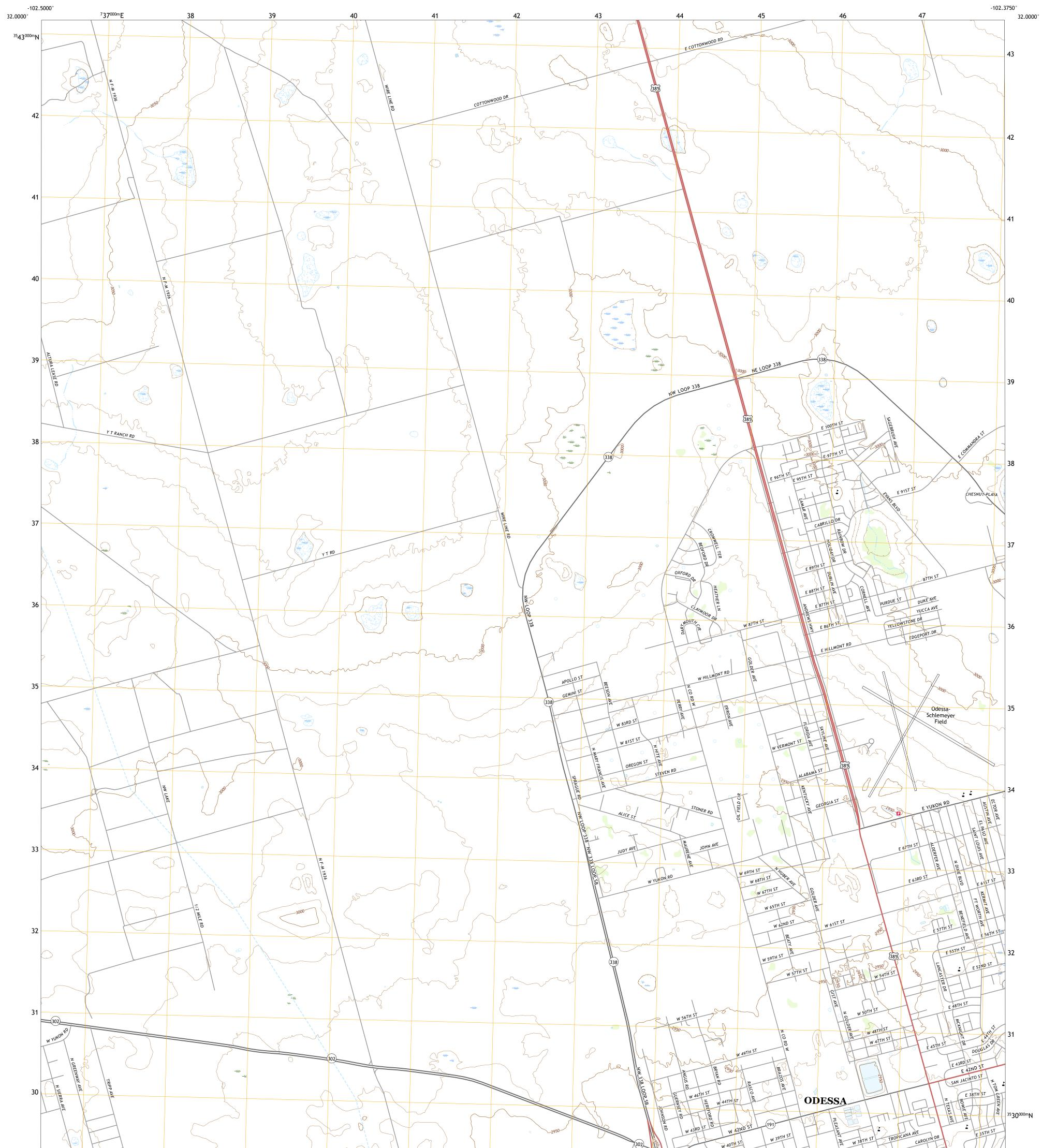



## U.S. DEPARTMENT OF THE INTERIOR U.S. GEOLOGICAL SURVEY









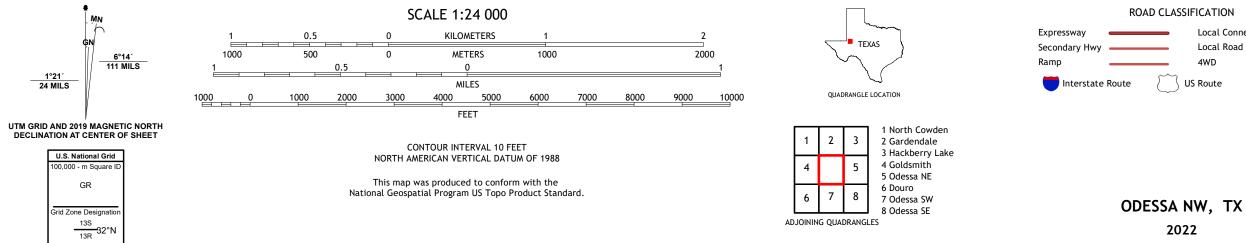
Produced by the United States Geological Survey North American Datum of 1983 (NAD83) World Geodetic System of 1984 (WGS84). Projection and 1 000-meter grid:Universal Transverse Mercator, Zone 13R This map is not a legal document. Boundaries may be generalized for this map scale. Private lands within government reservations may not be shown. Obtain permission before entering private lands.

.....NAIP, October 2016 - November 2016 U.S. Census Bureau, 2015 - 2018 ......GNIS, 2008 - 2021 .....National Hydrography Dataset, 2004 - 2018 .....National Elevation Dataset, 2019 .....Multiple sources; see metadata file 2019 - 2021 Imagery.... Roads..... Names..... Hydrography..... Contours.. Boundaries... ..FWS National Wetlands Inventory Not Available Wetlands...

ĠN

GR

1°21´ 24 MILS





2022

