


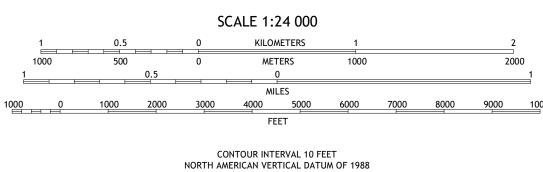


..FWS National Wetlands Inventory Not Available

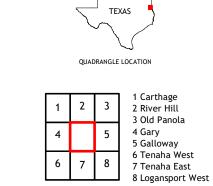


Grid Zone Designat

15S 15R 32°N



This map was produced to conform with the National Geospatial Program US Topo Product Standard.



ADJOINING QUADRANGLES

