

..FWS National Wetlands Inventory Not Available

92

Produced by the United States Geological Survey

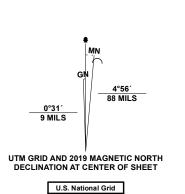
91

Wetlands...

29.0000°

-100.1250°

93



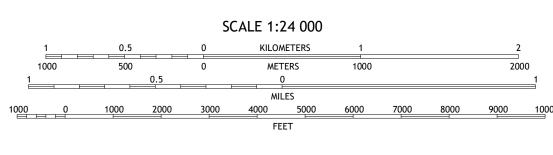
LT

Grid Zone Designation

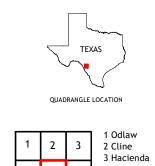
MT

94

95



97



ADJOINING QUADRANGLES

4 Goofy Lake 5 Sand Mountain

6 Chacon Creek NW 7 Chacon Creek NE 8 La Pryor NW

99

LT 00 MT



 $^{4}02^{000m}E$

-100.0000° 29.0000°