
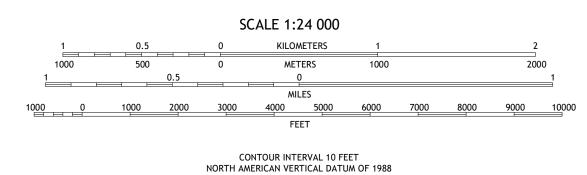


-94.7500°

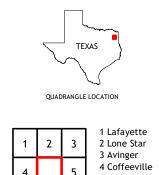


US

Grid Zone Designation



This map was produced to conform with the National Geospatial Program US Topo Product Standard.



ADJOINING QUADRANGLES

5 Lassater 6 Glenwood 7 Ashland

8 Harleton



-94.6250°