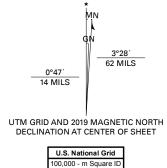




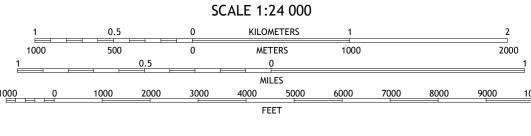
..FWS National Wetlands Inventory 2004 - 2006

Produced by the United States Geological Survey

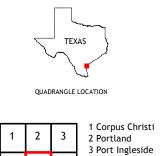
Boundaries...



Grid Zone Designation







ADJOINING QUADRANGLES

4 Oso Creek NW 5 Crane Islands NW

6 Chapman Ranch 7 Pita Island

8 Crane Islands SW

ROAD CLASSIFICATION