




..FWS National Wetlands Inventory Not Available

Produced by the United States Geological Survey

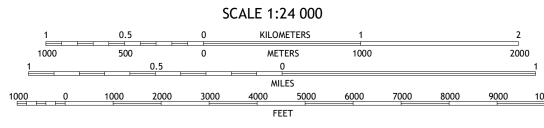
North American Datum of 1983 (NAD83) World Geodetic System of 1984 (WGS84). Projection and 1 000-meter grid:Universal Transverse Mercator, Zone 13R

Wetlands...



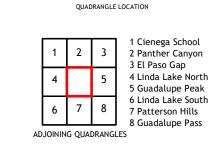
ER

Grid Zone Designa 13S 13R 32°N



CONTOUR INTERVAL 40 FEET NORTH AMERICAN VERTICAL DATUM OF 1988

This map was produced to conform with the National Geospatial Program US Topo Product Standard.



ROAD CLASSIFICATION

US Route

4WD

Secondary Hwy -

Interstate Route

Ramp