


83

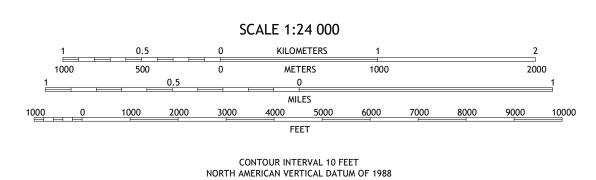
82

30.1250°

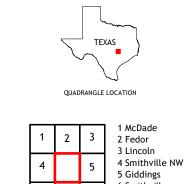
-97.1250°



Grid Zone Designation



This map was produced to conform with the National Geospatial Program US Topo Product Standard.



ADJOINING QUADRANGLES

7 8 6 Smithville 7 Winchester

8 Warda



2022

692 000mE

-97.0000° <sup>30.1250°</sup>