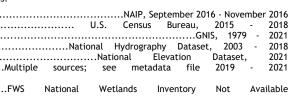


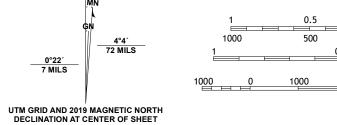


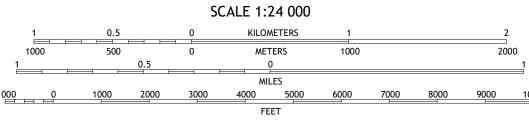
North American Datum of 1983 (NAD83) World Geodetic System of 1984 (WGS84). Projection and 1 000-meter grid:Universal Transverse Mercator, Zone 14S



0°22′ 7 MILS


Grid Zone Designation 14S





CONTOUR INTERVAL 10 FEET NORTH AMERICAN VERTICAL DATUM OF 1988

This map was produced to conform with the National Geospatial Program US Topo Product Standard.



Local Road

State Route

4WD

US Route

Secondary Hwy -

Interstate Route

Ramp