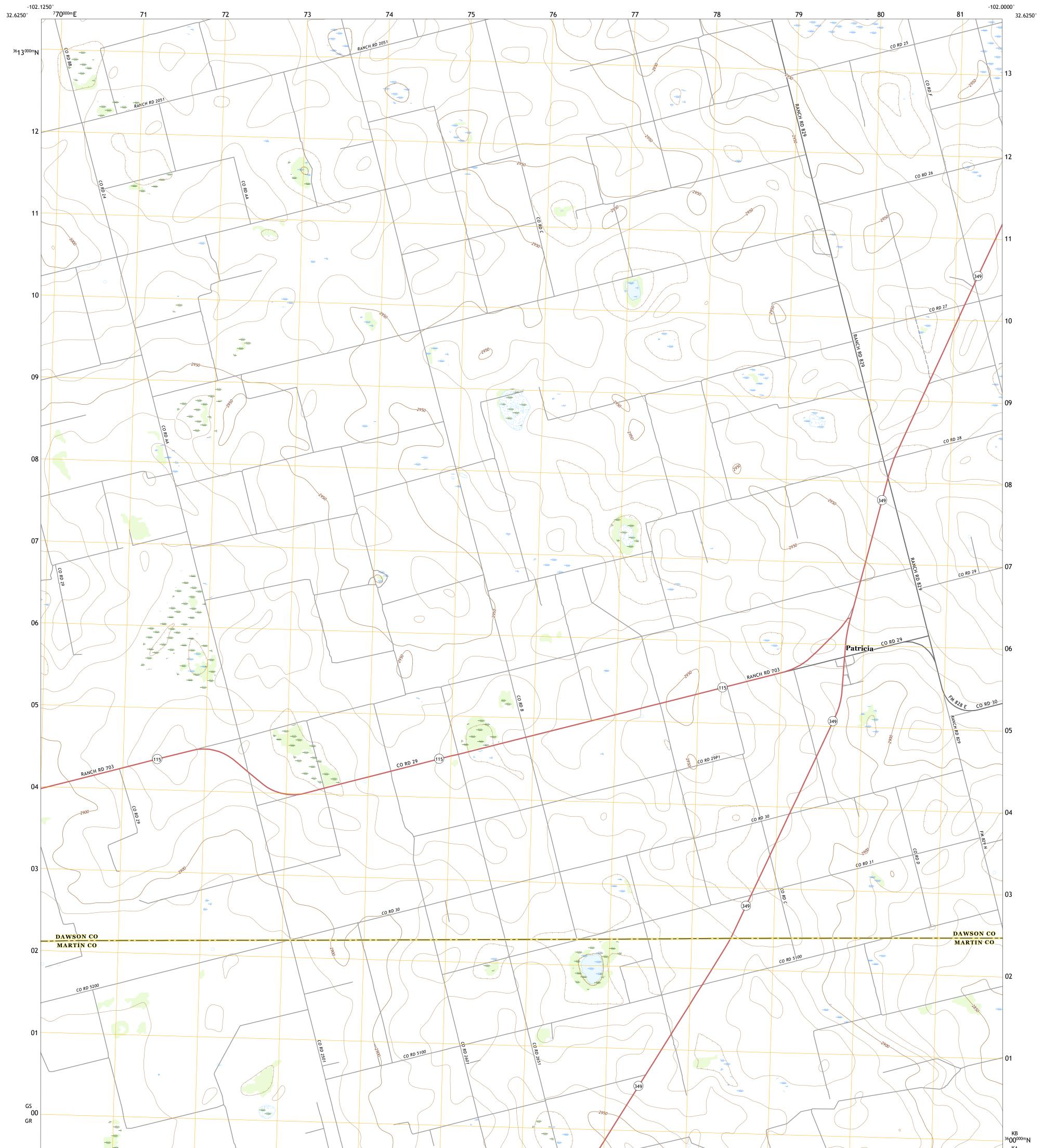
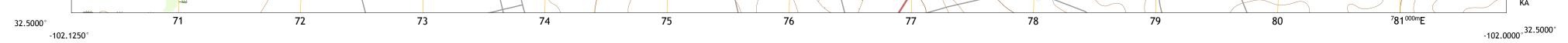


U.S. DEPARTMENT OF THE INTERIOR U.S. GEOLOGICAL SURVEY



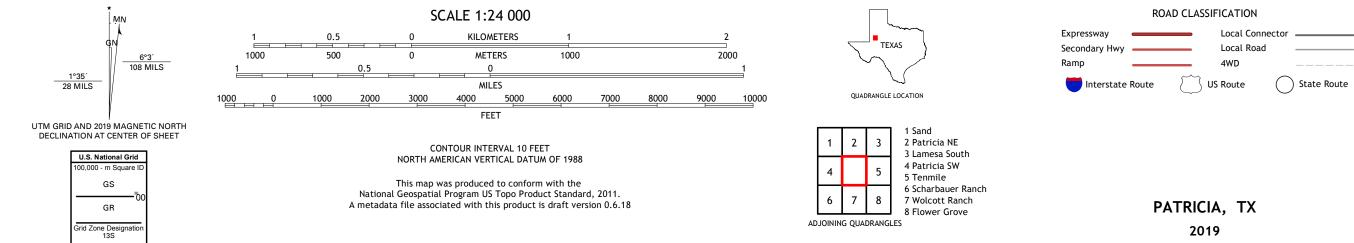
PATRICIA QUADRANGLE TEXAS 7.5-MINUTE SERIES





Produced by the United States Geological Survey North American Datum of 1983 (NAD83) World Geodetic System of 1984 (WGS84). Projection and 1 000-meter grid:Universal Transverse Mercator, Zone 13S This map is not a legal document. Boundaries may be generalized for this map scale. Private lands within government reservations may not be shown. Obtain permission before entering private lands.

.....NAIP, October 2016 - December 2016ONIS, 2015 - 2018GNIS, 1979National Hydrography Dataset, 2004 - 2018National Elevation Dataset, 2007Multiple sources; see metadata file 2016 - 2017 Imagery... Roads..... Names..... Hydrography..... Contours.. Boundaries... ..FWS National Wetlands Inventory 2004 - 2008 Wetlands...



NSN. 7643016397635 NGA REF NO. US GS X 24 K 34396
