


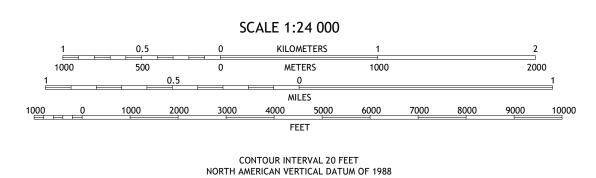
 30.2500°

-98.3750°

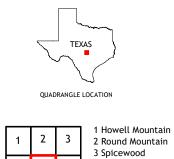


NU

Grid Zone Designation



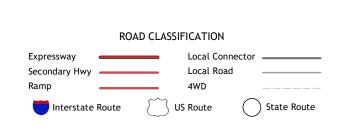
This map was produced to conform with the National Geospatial Program US Topo Product Standard.



ADJOINING QUADRANGLES

4 Johnson City 5 Hammetts Crossing

7 8 6 Monument Hill 7 Yeager Creek 8 Henly



-98.2500°