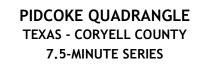
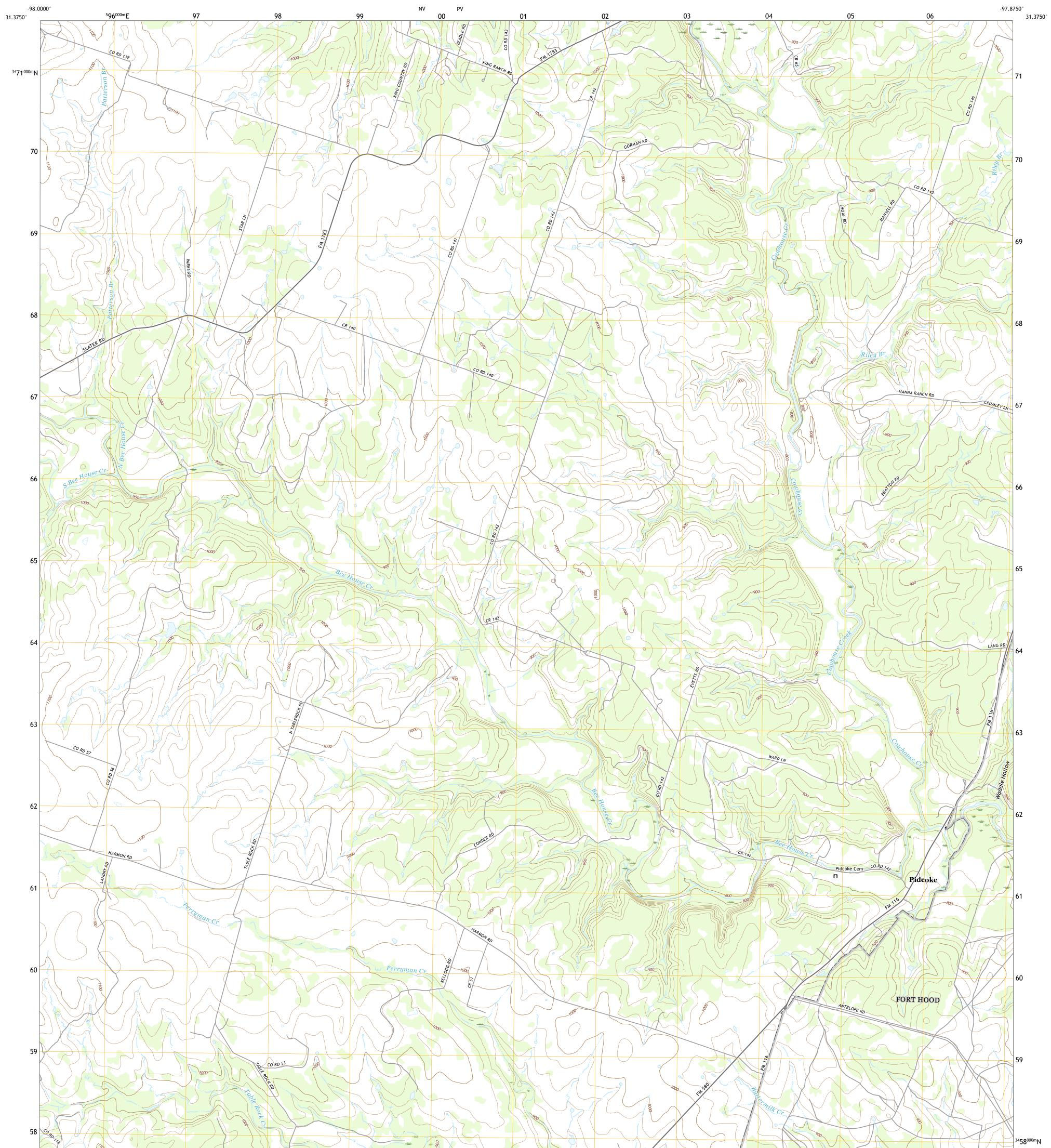


U.S. DEPARTMENT OF THE INTERIOR U.S. GEOLOGICAL SURVEY



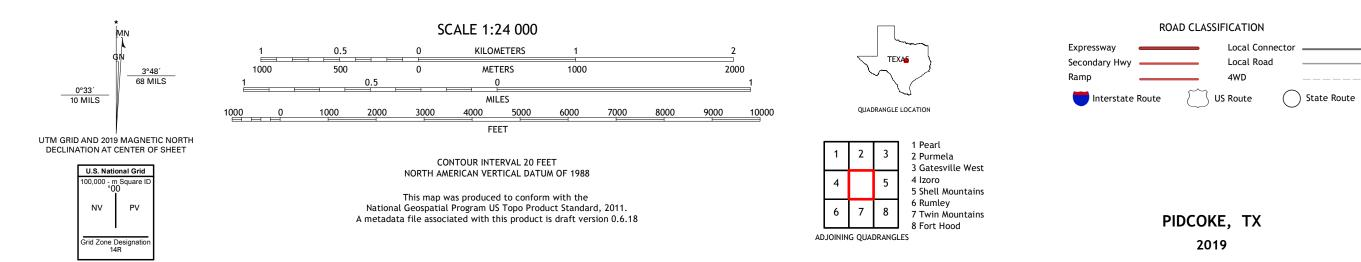






Produced by the United States Geological Survey North American Datum of 1983 (NAD83) World Geodetic System of 1984 (WGS84). Projection and 1 000-meter grid:Universal Transverse Mercator, Zone 14R This map is not a legal document. Boundaries may be generalized for this map scale. Private lands within government reservations may not be shown. Obtain permission before entering private lands.

Imagery......NAIP, August 2016 - November 2016 Roads......U.S. Census Bureau, 2015 - 2018 Names.....GNIS, 1979 - 2018 Hydrography.....National Hydrography Dataset, 2002 Contours.....National Elevation Dataset, 2003 - 2012 Boundaries.....Multiple sources; see metadata file 2016 - 2017 Wetlands.....FWS National Wetlands Inventory 1981 - 2008



NSN. 7643016397702 NGA REF NO. US GSX24K35049