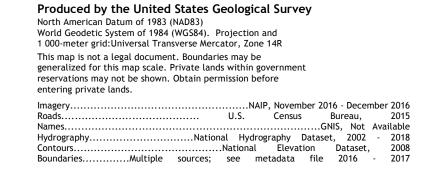


-98.7500° 28.0000°




..FWS National Wetlands Inventory 1983 - 2005

13

28.0000°

-98.8750°

15




NS

NR

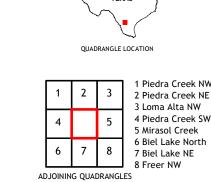
Grid Zone Designation

17

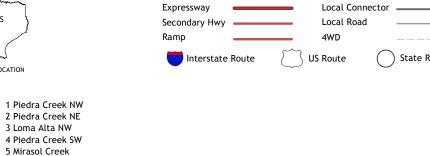


This map was produced to conform with the National Geospatial Program US Topo Product Standard, 2011. A metadata file associated with this product is draft version 0.6.18

19



21



22

23

ROAD CLASSIFICATION

⁵24^{000m}E

State Route