


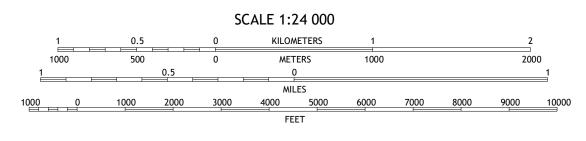
Wetlands...



NS

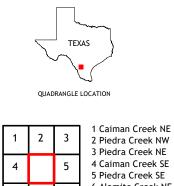
NR

Grid Zone Designation



CONTOUR INTERVAL 10 FEET NORTH AMERICAN VERTICAL DATUM OF 1988

This map was produced to conform with the National Geospatial Program US Topo Product Standard.



ADJOINING QUADRANGLES

6 Alamito Creek NE 7 Biel Lake North 8 Biel Lake NE

