








Produced by the United States Geological Survey North American Datum of 1983 (NAD83) World Geodetic System of 1984 (WGS84). Projection and 1 000-meter grid:Universal Transverse Mercator, Zone 14S This map is not a legal document. Boundaries may be generalized for this map scale. Private lands within government reservations may not be shown. Obtain permission before entering private lands.NAIP, September 2016 - November 2016
U.S. Census Bureau, 2015 - 2018
........GNIS, 1979 - 2018 Imagery... Roads..... Names....National Hydrography Dataset, 2002 - 2018National Elevation Dataset, 2004 - 2005Multiple sources; see metadata file 2016 - 2017 Hydrography.....

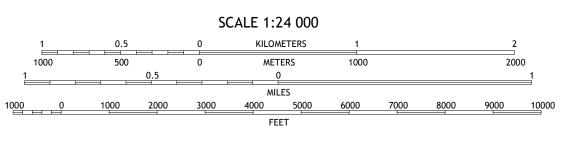
Wetlands Inventory 1981 - 1983

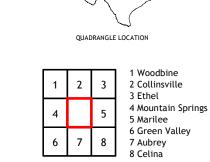
Boundaries...



РВ

Grid Zone Designation





ADJOINING QUADRANGLES

