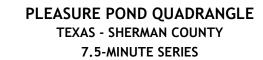
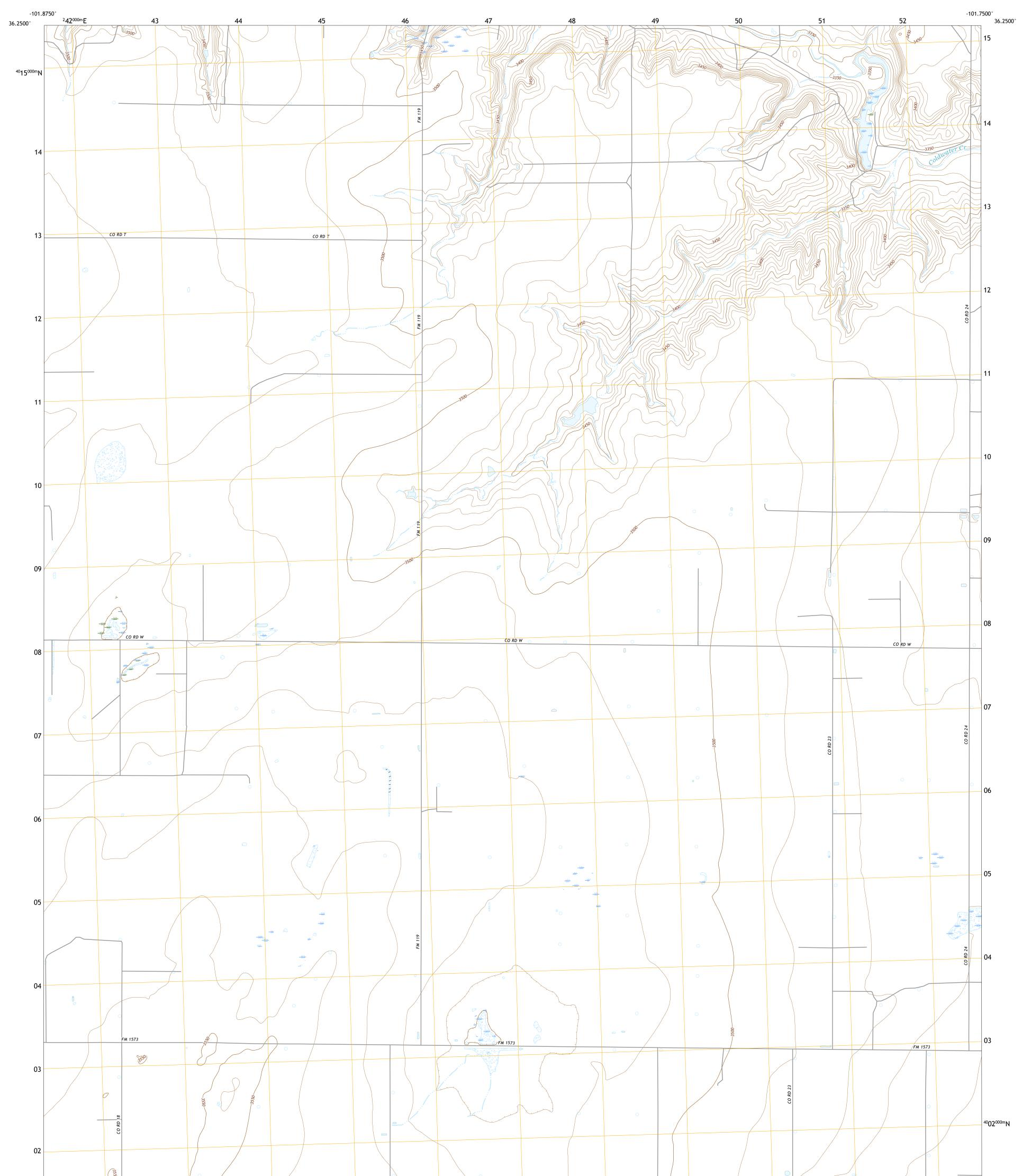


U.S. DEPARTMENT OF THE INTERIOR U.S. GEOLOGICAL SURVEY






The National Map US Topo



Produced by the United States Geological Survey North American Datum of 1983 (NAD83) World Geodetic System of 1984 (WGS84). Projection and 1 000-meter grid:Universal Transverse Mercator, Zone 14S This map is not a legal document. Boundaries may be generalized for this map scale. Private lands within government reservations may not be shown. Obtain permission before entering private lands.

.....NAIP, September 2016 - November 2016 U.S. Census Bureau, 2015GNIS, 1979National Hydrography Dataset, 2004 - 2018National Elevation Dataset, 2002Multiple sources; see metadata file 2016 - 2017 Imagery.... Roads..... Names..... Hydrography..... Contours.... Boundaries..... Wetlands... ..FWS National Wetlands Inventory 2003 - 2005



NSN. 7 6 4 3 0 1 6 3 9 7 7 5 9 NGA REF NO. US GSX 2 4 K 3 5 6 7 9

State Route