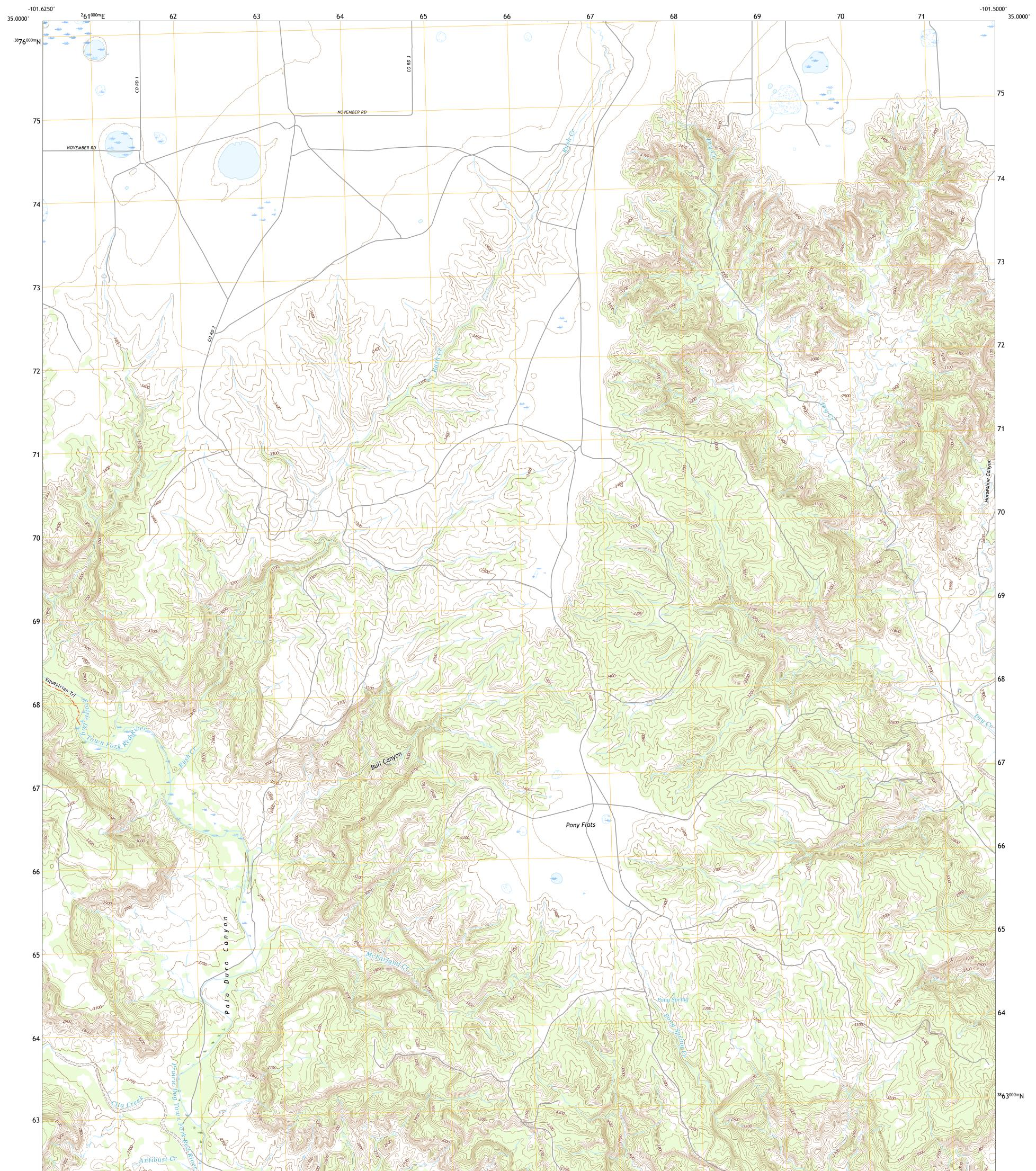





PONY FLATS QUADRANGLE TEXAS - ARMSTRONG COUNTY 7.5-MINUTE SERIES





Produced by the United States Geological Survey North American Datum of 1983 (NAD83) World Geodetic System of 1984 (WGS84). Projection and 1 000-meter grid:Universal Transverse Mercator, Zone 14S This map is not a legal document. Boundaries may be generalized for this map scale. Private lands within government reservations may not be shown. Obtain permission before entering private lands.



. MN

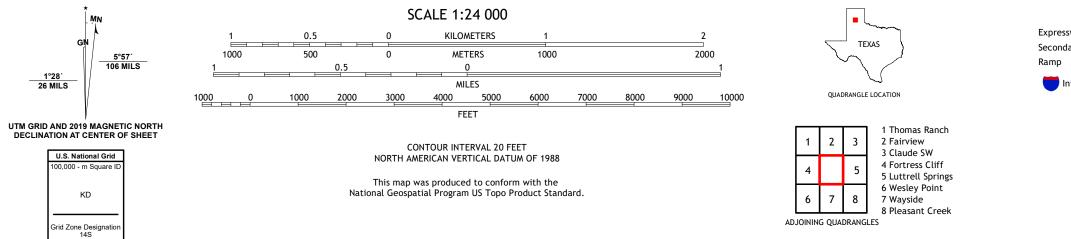
GN

U.S. National Grid 100,000 - m Square ID

KD

Grid Zone Designatio 14S

1°28´ 26 MILS



ROAD CLASSIFICATION Local Connector Expressway Local Road Secondary Hwy 🗕 _____ 4WD _____ US Route State Route 🛑 Interstate Route

PONY FLATS, TX

2022

