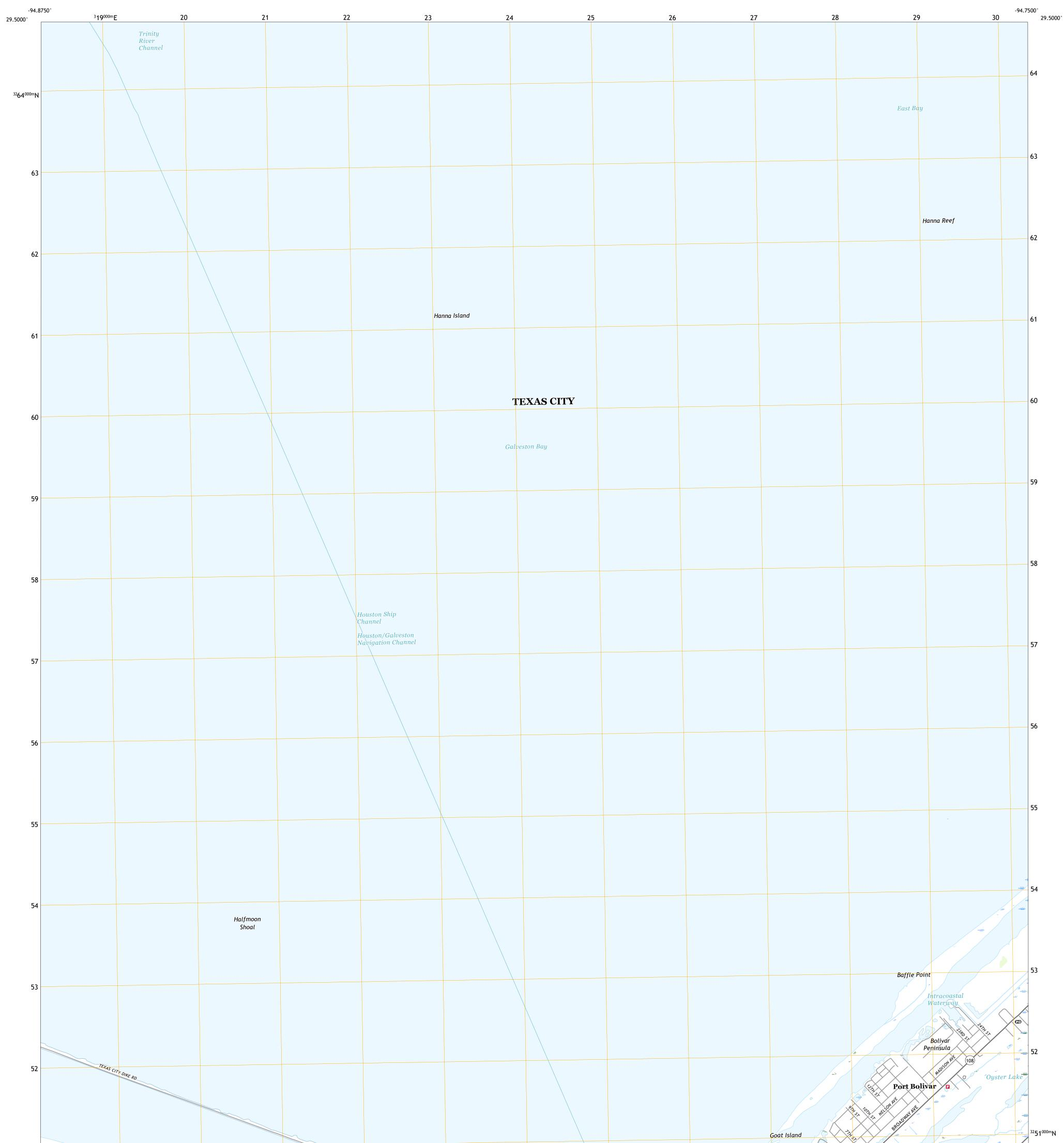
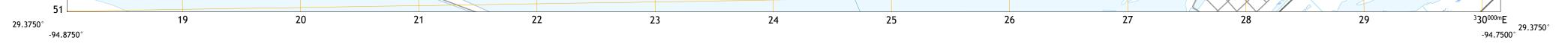
Science for a changing world



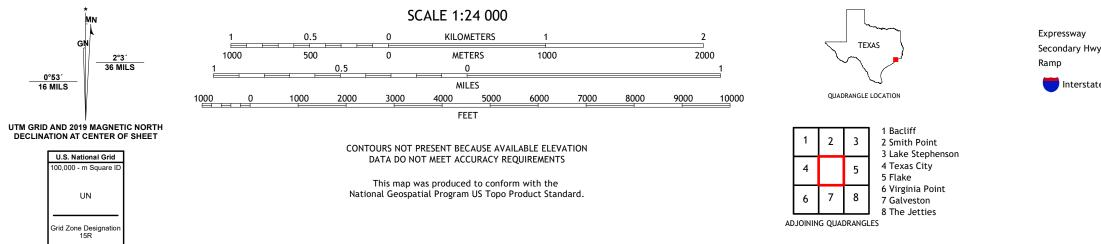






Produced by the United States Geological Survey North American Datum of 1983 (NAD83) World Geodetic System of 1984 (WGS84). Projection and 1 000-meter grid:Universal Transverse Mercator, Zone 15R This map is not a legal document. Boundaries may be generalized for this map scale. Private lands within government reservations may not be shown. Obtain permission before entering private lands.

Imagery......NAIP, September 2016 - November 2016 Roads......GNIS, 1979 - 2022 Hydrography......GNIS, 1979 - 2022 Hydrography.....National Hydrography Dataset, 2003 - 2018 Contours.....National Elevation Dataset, Not Available Boundaries.....Multiple sources; see metadata file 2019 - 2021 Wetlands.....FWS National Wetlands Inventory Not Available





PORT BOLIVAR, TX

2022

