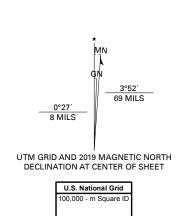


POTH, TX

2019

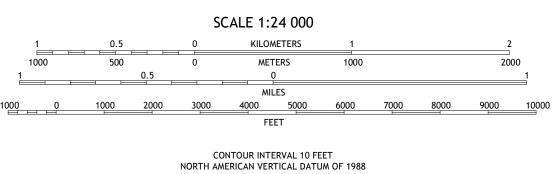
29.0000°

-98.1250°

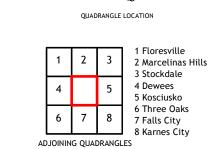


Grid Zone Designation 14R

89



This map was produced to conform with the National Geospatial Program US Topo Product Standard, 2011. A metadata file associated with this product is draft version 0.6.18



<sup>5</sup>97<sup>000m</sup>E

-98.0000° 29.0000°