
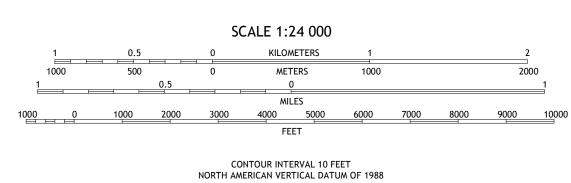


-97.5000°



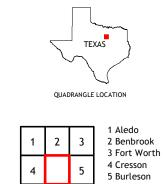
PA

Grid Zone Designation



This map was produced to conform with the National Geospatial Program US Topo Product Standard, 2011.

A metadata file associated with this product is draft version 0.6.18



ADJOINING QUADRANGLES

6 Godley 7 Joshua

8 Keene

