


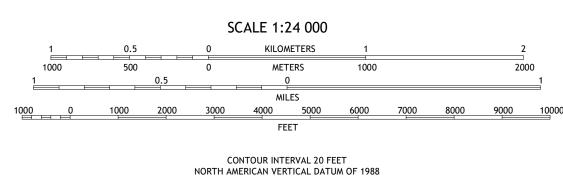
30.3750°

-101.6250°

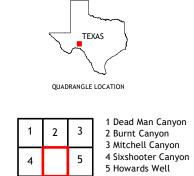


KU

Grid Zone Designation 14R



This map was produced to conform with the National Geospatial Program US Topo Product Standard.



ADJOINING QUADRANGLES

6 Post Canyon 7 Antone Canyon 8 Howards Well SW



3363^{000m}N

30.3750° -101.5000°

²59^{000m}E