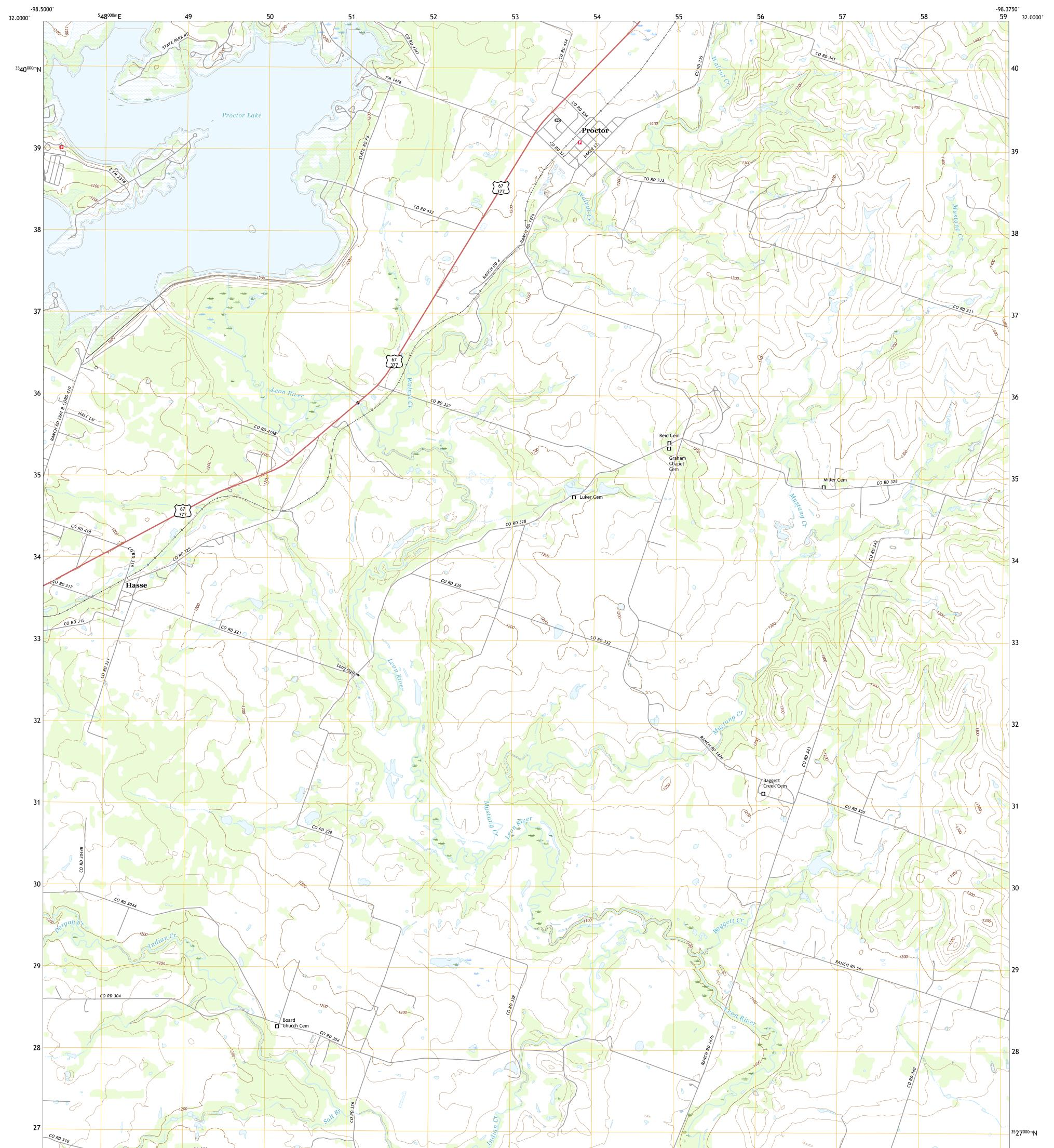



U.S. DEPARTMENT OF THE INTERIOR U.S. GEOLOGICAL SURVEY





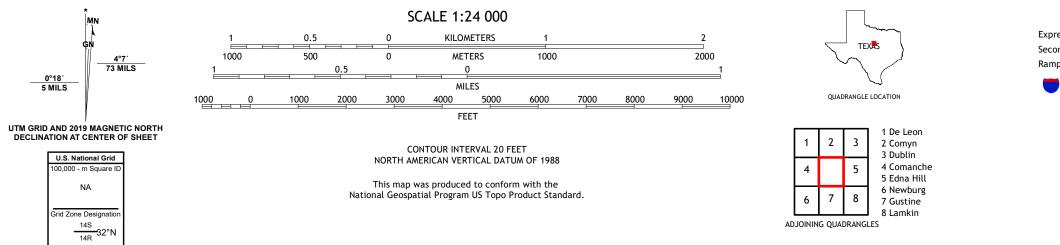




Produced by the United States Geological Survey North American Datum of 1983 (NAD83) World Geodetic System of 1984 (WGS84). Projection and 1 000-meter grid:Universal Transverse Mercator, Zone 14R This map is not a legal document. Boundaries may be generalized for this map scale. Private lands within government reservations may not be shown. Obtain permission before entering private lands.

.....NAIP, August 2016 - November 2016U.S. Census Bureau, 2015 - 2018GNIS, 1979 - 2022Autional Hydrography Dataset, 2002 - 2018National Elevation Dataset, 2019Multiple sources; see metadata file 2019 - 2021 Imagery.... Roads..... Names..... Hydrography..... Contours..... Boundaries...... Wetlands... ..FWS National Wetlands Inventory Not Available

0°18′ 5 MILS



ROAD CLASSIFICATION Local Connector _____ Expressway Local Road Secondary Hwy 🗕 _____ Ramp 4WD US Route State Route 🛑 Interstate Route

PROCTOR, TX

2022

