



Produced by the United States Geological Survey

North American Datum of 1983 (NAD83) World Geodetic System of 1984 (WGS84). Projection and 1 000-meter grid:Universal Transverse Mercator, Zone 14R


entering private lands.

Hydrography...... Contours.....

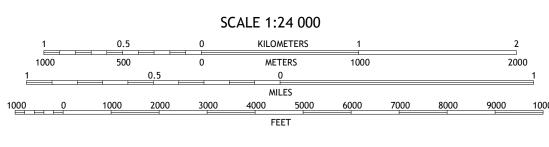
Imagery... Roads..... Names....

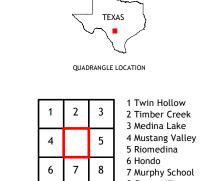
Boundaries...

Wetlands...



Grid Zone Designation





ADJOINING QUADRANGLES

8 Castroville

