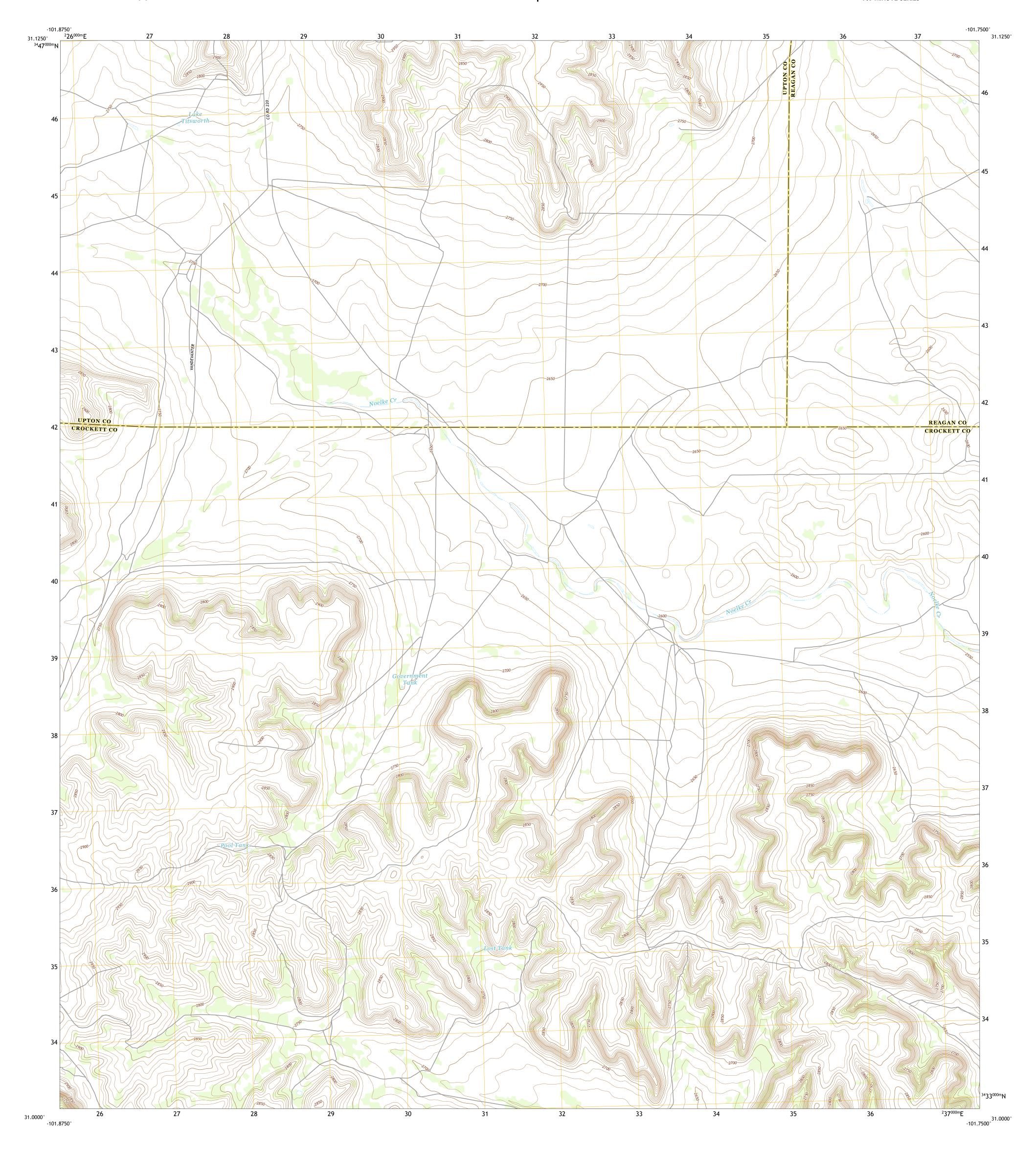
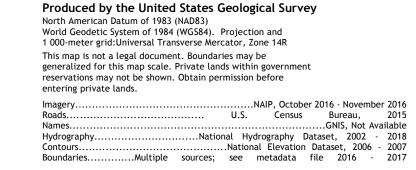

RANKIN SE QUADRANGLE TEXAS 7.5-MINUTE SERIES



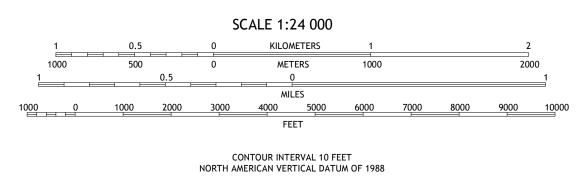


Wetlands...

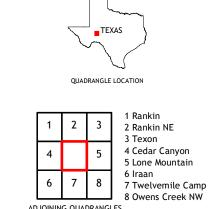
..FWS National Wetlands Inventory Not Available



Grid Zone Designation 14R



This map was produced to conform with the National Geospatial Program US Topo Product Standard, 2011. A metadata file associated with this product is draft version 0.6.18



ADJOINING QUADRANGLES

