


57

30.1250°

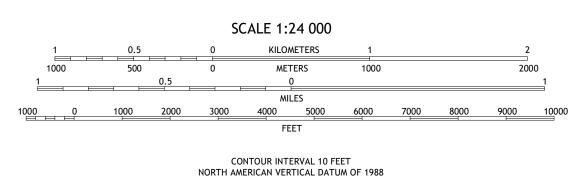
-100.5000°



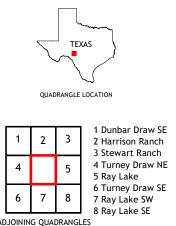
LU

Grid Zone Designation

59



This map was produced to conform with the National Geospatial Program US Topo Product Standard.



ADJOINING QUADRANGLES



<sup>3</sup>67<sup>000m</sup>E

30.1250° -100.3750°