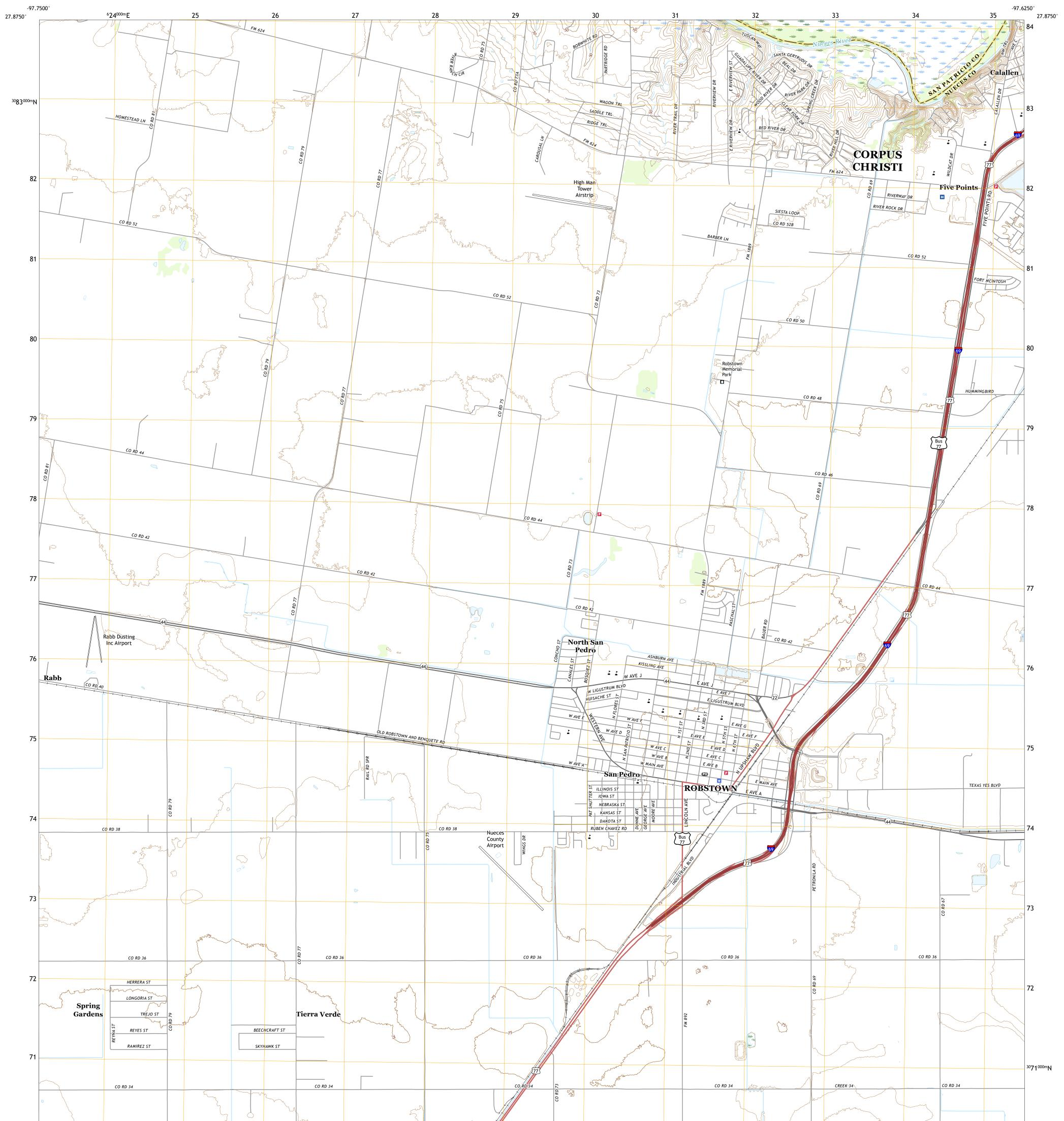



## U.S. DEPARTMENT OF THE INTERIOR U.S. GEOLOGICAL SURVEY



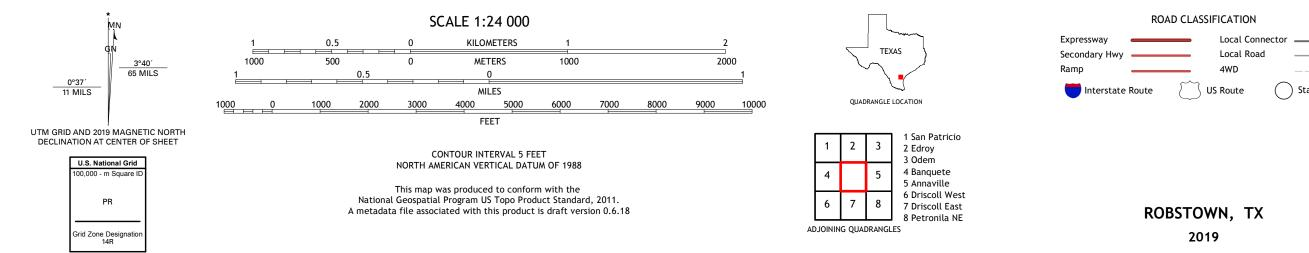
ROBSTOWN QUADRANGLE TEXAS 7.5-MINUTE SERIES





Produced by the United States Geological Survey North American Datum of 1983 (NAD83) World Geodetic System of 1984 (WGS84). Projection and 1 000-meter grid:Universal Transverse Mercator, Zone 14R This map is not a legal document. Boundaries may be generalized for this map scale. Private lands within government reservations may not be shown. Obtain permission before entering private lands.

Imagery......NAIP, October 2016 - December 2016Roads.....NAIP, October 2016 - December 2016Roads......NationalNames......GNIS, 1979 - 2018Hydrography.....NationalHydrography.....NationalElevationDataset, 2003 - 2018Contours.....NationalBoundaries.....NultipleSources; seemetadataFWSNationalWetlandsInventory1992 -2006



NSN. 7643016397955 NGA REF NO. US GS X 24 K 38171

State Route