


28.0000°

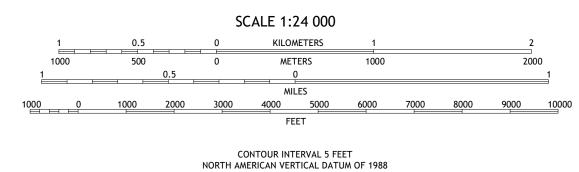
-97.1250°



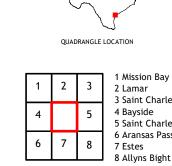
PS

PR

Grid Zone Designation



This map was produced to conform with the National Geospatial Program US Topo Product Standard.



ADJOINING QUADRANGLES

2022

ROAD CLASSIFICATION

US Route

Secondary Hwy -

Local Connector —

State Route

Local Road

4WD