
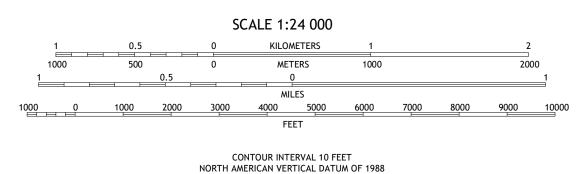


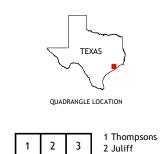
..FWS National Wetlands Inventory Not Available



Grid Zone Designation 15R



This map was produced to conform with the National Geospatial Program US Topo Product Standard.



ADJOINING QUADRANGLES

4 Otey 5 Liverpool

6 East Column

6 East Columbia

8 Danbury

