
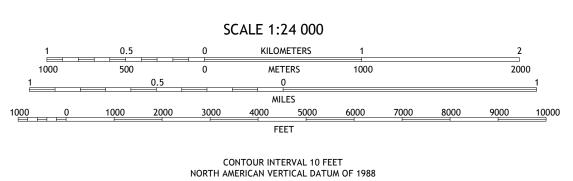


Wetlands Inventory Not Available

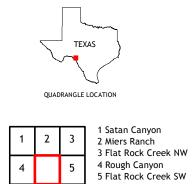


LT

Grid Zone Designation



This map was produced to conform with the National Geospatial Program US Topo Product Standard, 2011. A metadata file associated with this product is draft version 0.6.18



ADJOINING QUADRANGLES

6 Del Rio NW 7 Del Rio NE 8 Mud Creek North

