
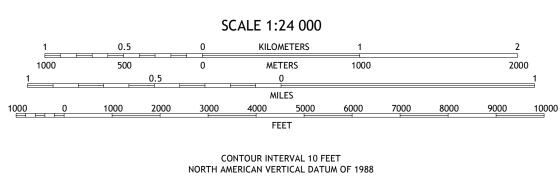


Wetlands...

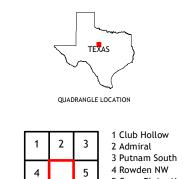


MA

Grid Zone Designation 14S



This map was produced to conform with the National Geospatial Program US Topo Product Standard, 2011. A metadata file associated with this product is draft version 0.6.18



ADJOINING QUADRANGLES

5 Cross Plains North 6 Crooked Creek 7 Webbville

8 Cross Cut



