
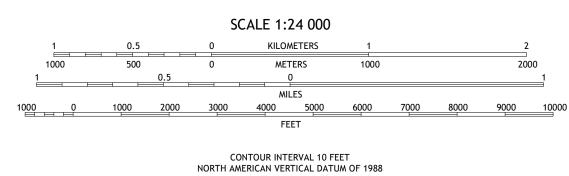


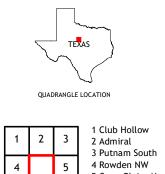
..FWS National Wetlands Inventory Not Available



Grid Zone Designation



This map was produced to conform with the National Geospatial Program US Topo Product Standard.



ADJOINING QUADRANGLES

5 Cross Plains North 6 Crooked Creek 7 Webbville

8 Cross Cut

