

State Route

U.S. National Grid 100,000 - m Square ID

QB

Grid Zone Designation 14S

1 000-meter grid:Universal Transverse Mercator, Zone 14S

generalized for this map scale. Private lands within government reservations may not be shown. Obtain permission before

This map is not a legal document. Boundaries may be

entering private lands.

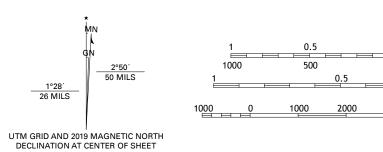
Hydrography.....

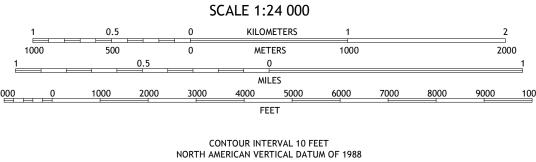
Imagery... Roads....

Names....

Boundaries...

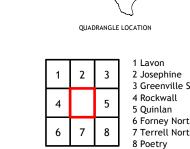
Wetlands...





This map was produced to conform with the National Geospatial Program US Topo Product Standard, 2011.

A metadata file associated with this product is draft version 0.6.18



Secondary Hwy

Interstate Route

Ramp

Local Road

4WD

US Route