

0°14′ 4 MILS

Grid Zone Designation

Produced by the United States Geological Survey

generalized for this map scale. Private lands within government reservations may not be shown. Obtain permission before

North American Datum of 1983 (NAD83) World Geodetic System of 1984 (WGS84). Projection and 1 000-meter grid:Universal Transverse Mercator, Zone 14S

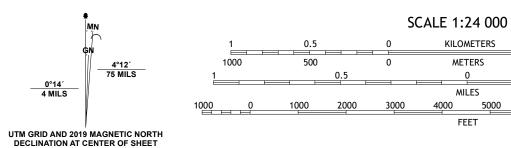
This map is not a legal document. Boundaries may be

entering private lands.

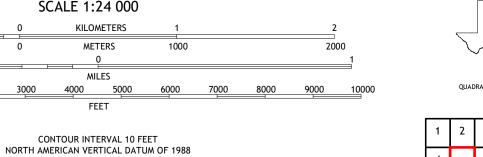
Hydrography.....


Imagery.... Roads..... Names.....

Boundaries...



This map was produced to conform with the National Geospatial Program US Topo Product Standard.





ADJOINING QUADRANGLES

State Route

ROAD CLASSIFICATION