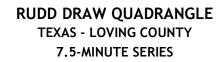
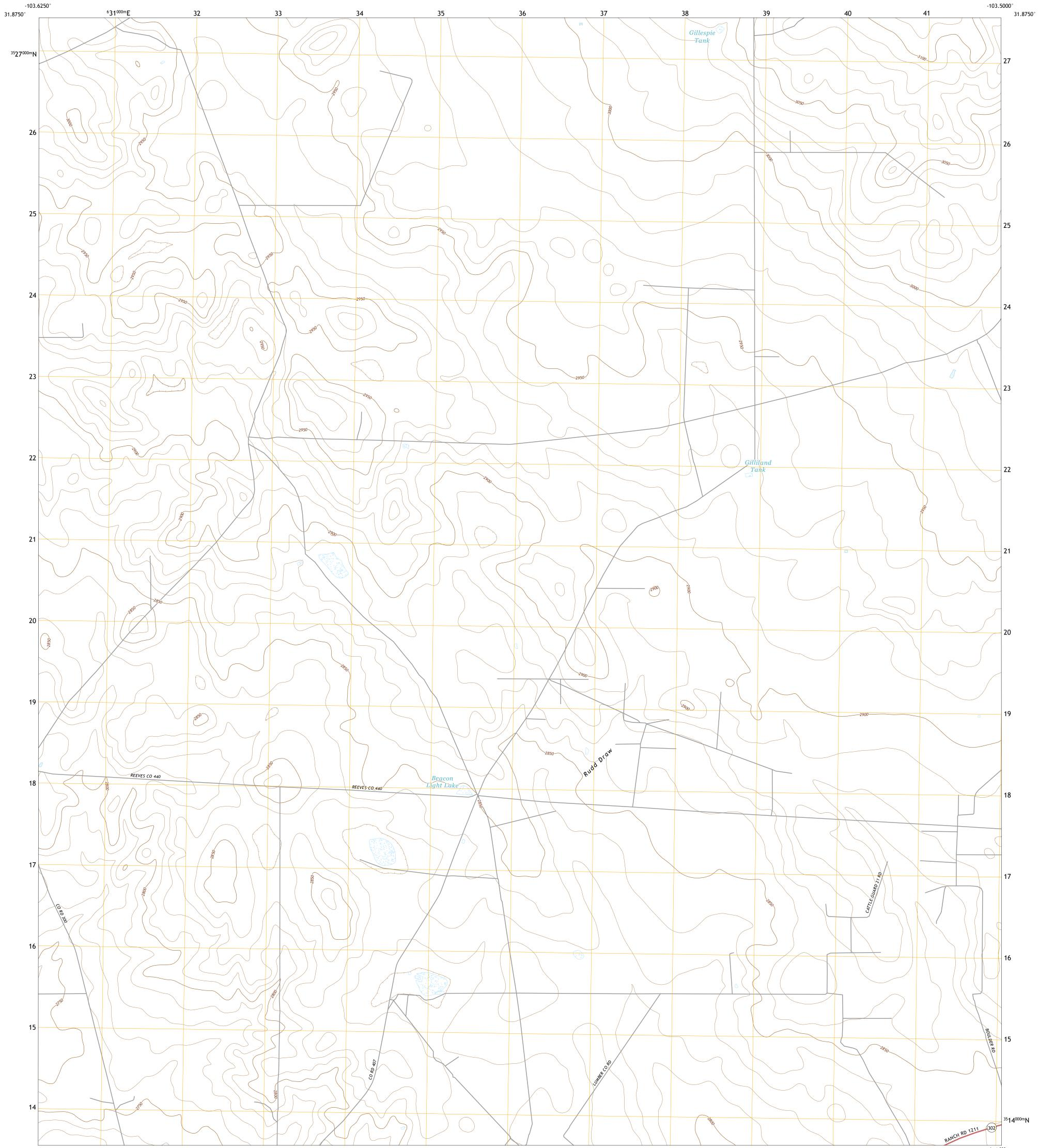


## The National Map US Topo

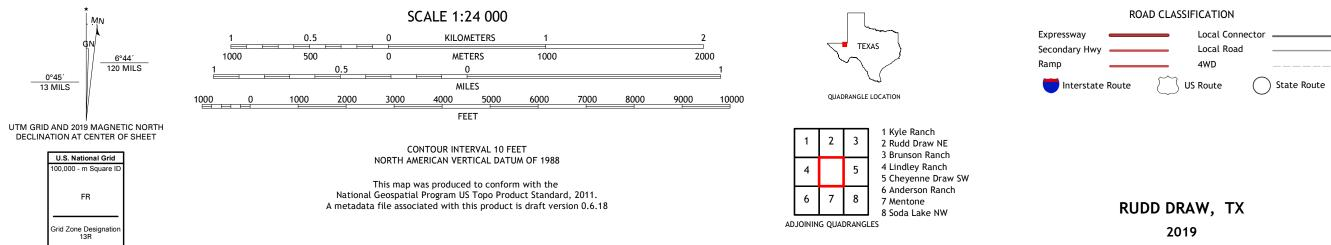






Produced by the United States Geological Survey North American Datum of 1983 (NAD83) World Geodetic System of 1984 (WGS84). Projection and 1 000-meter grid:Universal Transverse Mercator, Zone 13R This map is not a legal document. Boundaries may be generalized for this map scale. Private lands within government reservations may not be shown. Obtain permission before entering private lands.

.....NAIP, September 2016 - November 2016 U.S. Census Bureau, 2015 - 2018 .....GNIS, 2015 ......National Hydrography Dataset, 2002 - 2018 .....National Elevation Dataset, 2008 .....Aultiple sources; see metadata file 2016 - 2017 Imagery.... Roads..... Names..... Hydrography..... Contours..... Boundaries...... ..FWS National Wetlands Inventory Not Available Wetlands...



NSN. 7643016398022 NGA REF NO. US GS X 24 K 38 8 8

\_\_\_\_