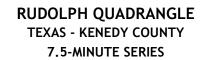
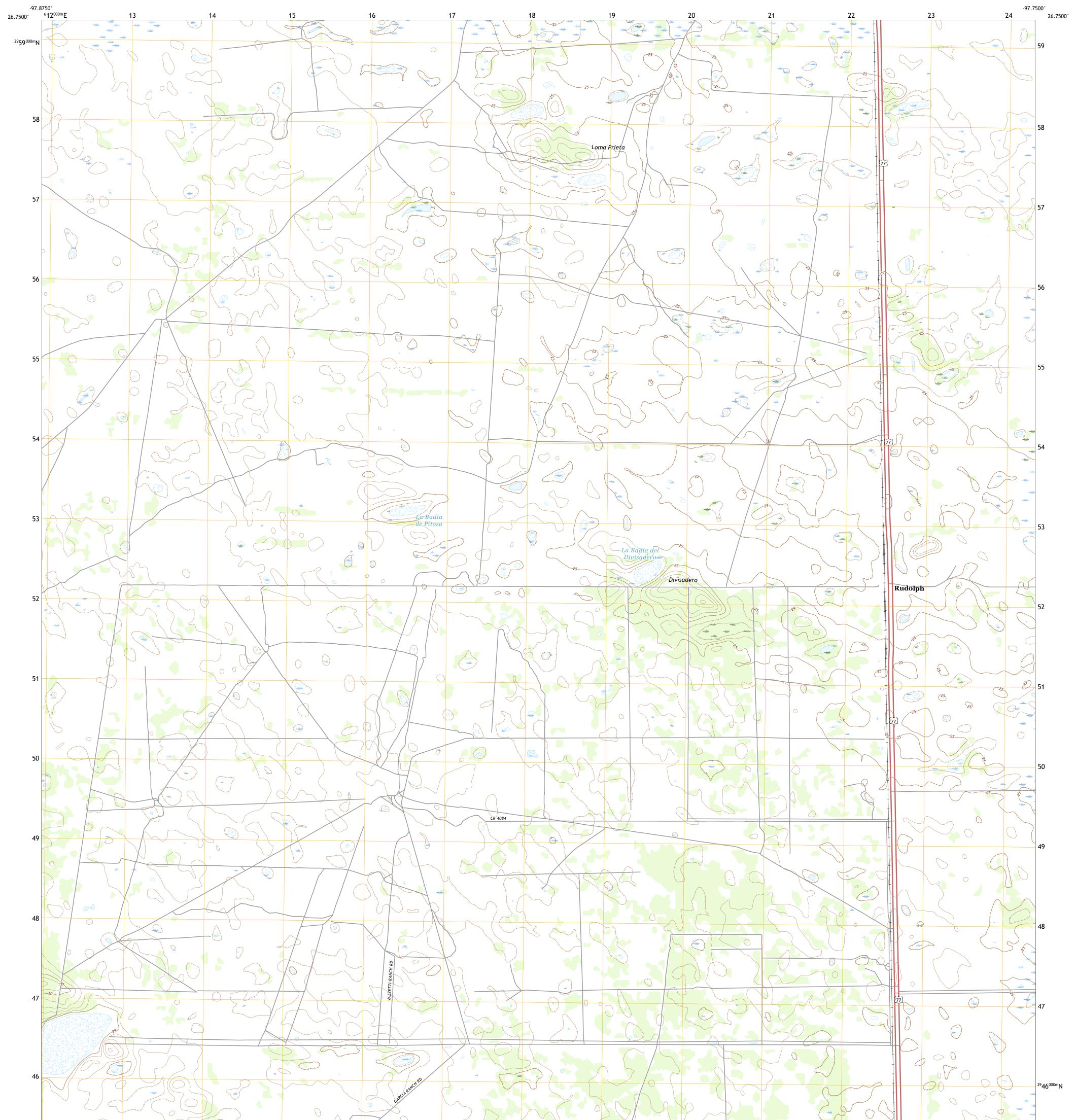


U.S. DEPARTMENT OF THE INTERIOR U.S. GEOLOGICAL SURVEY



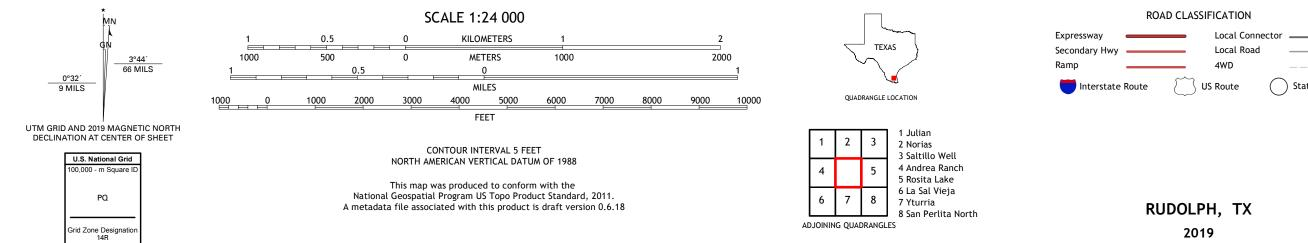






Produced by the United States Geological Survey North American Datum of 1983 (NAD83) World Geodetic System of 1984 (WGS84). Projection and 1 000-meter grid:Universal Transverse Mercator, Zone 14R This map is not a legal document. Boundaries may be generalized for this map scale. Private lands within government reservations may not be shown. Obtain permission before entering private lands.

...NAIP, November 2016 - December 2016 S. Census Bureau, 2015GNIS, 1979 Imagery... Roads..... Names.... Hydrography..... Contours.. Boundaries... 1994 Wetlands... ..FWS National Wetlands Inventory



NSN. 7643016398026

State Route