
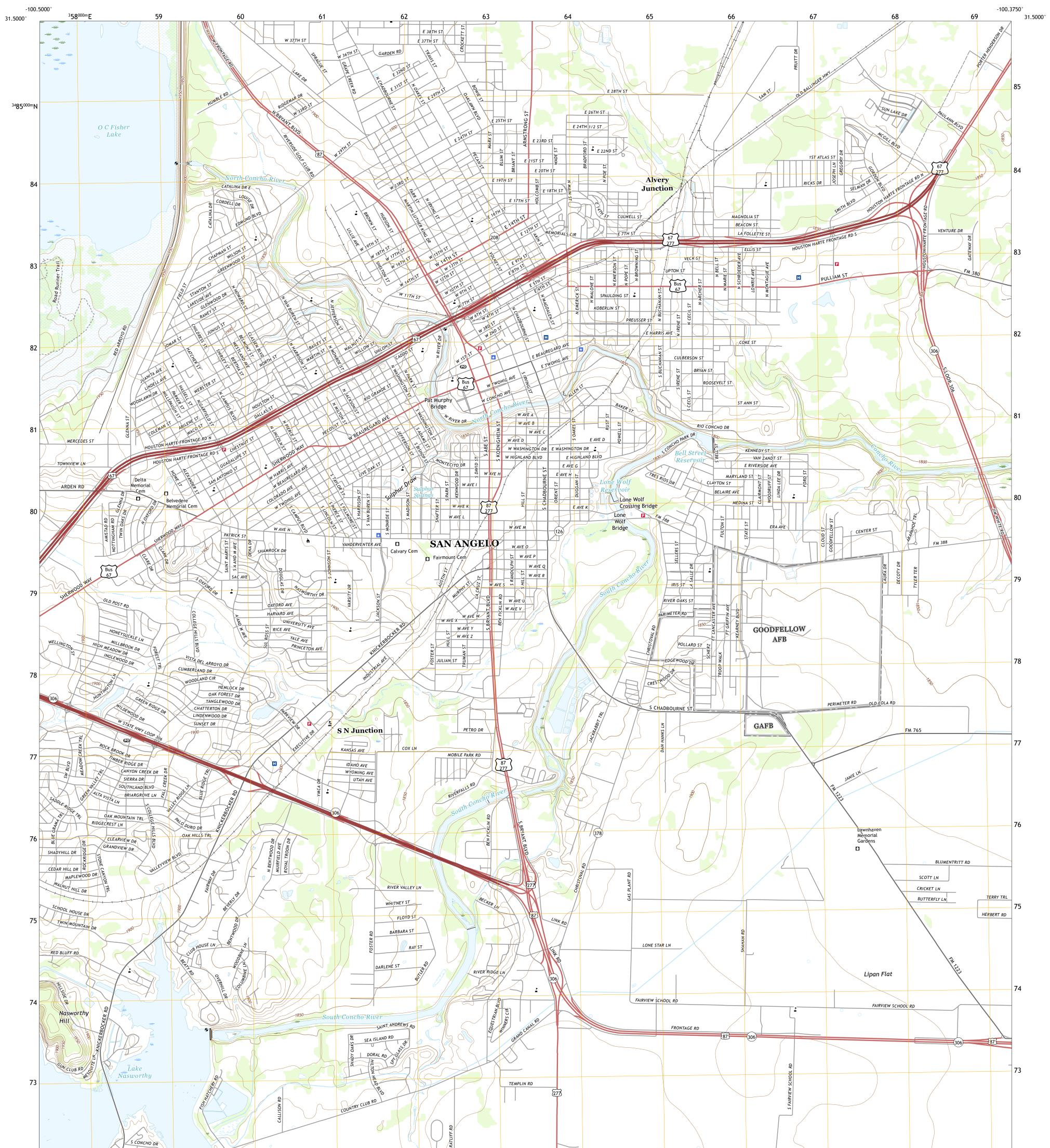


U.S. DEPARTMENT OF THE INTERIOR U.S. GEOLOGICAL SURVEY



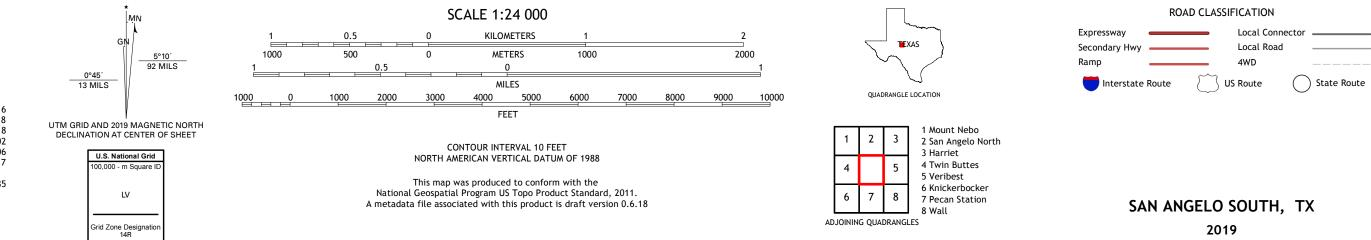






Produced by the United States Geological Survey North American Datum of 1983 (NAD83) World Geodetic System of 1984 (WGS84). Projection and 1 000-meter grid:Universal Transverse Mercator, Zone 14R This map is not a legal document. Boundaries may be generalized for this map scale. Private lands within government reservations may not be shown. Obtain permission before entering private lands.

Imagery......NAIP, August 2016 - November 2016Roads......NAIP, August 2016 - November 2016Roads......NationalNames......GNIS, 1979 - 2018Hydrography.....NationalHydrography.....NationalElevationDataset, 2006Boundaries.....MultipleSources; seemetadataFWSNationalWetlandsInventory1984 -1985



NSN. 7 6 4 3 0 1 6 3 9 8 0 7 8 NGA REF NO. US GS X 2 4 K 3 9 5 7 7