
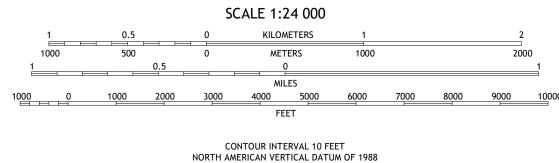


..FWS National Wetlands Inventory Not Available



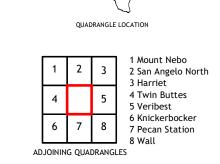
LV

Grid Zone Designati 14R



This map was produced to conform with the

National Geospatial Program US Topo Product Standard.



4WD

US Route

Secondary Hwy

Interstate Route

Ramp